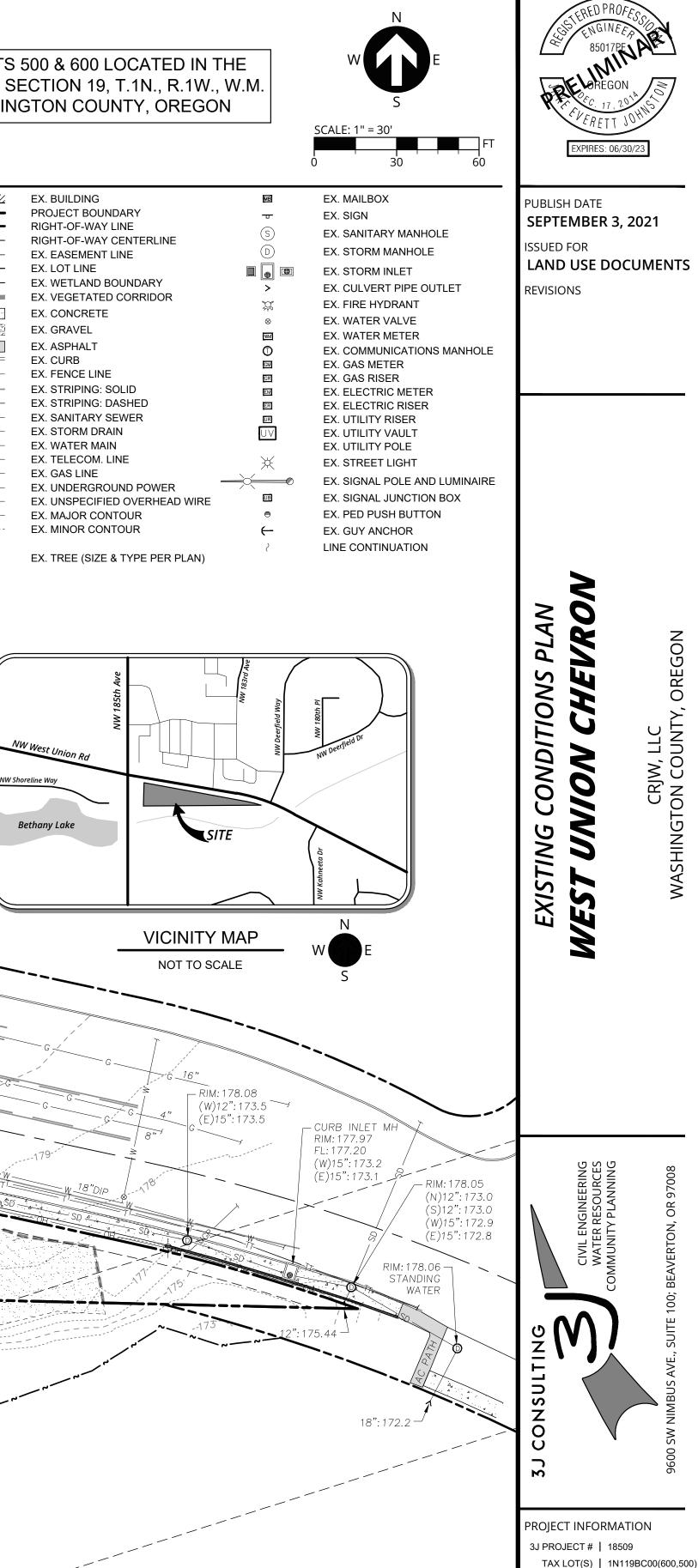


BORING	DEPTH OF BORING (FT)	DEPTH TO GROUNDWATER (FT)	INFILTRATION TEST NO.	DEPTH (FT)	FIELD MEASURED INFILTRATION RATE (IN/HR)
B-1	16.5	*	IT-1	4.5	0
B-2	16.5	*	IT-2	5.0	0
B-3	6.5	*	IT-3	5.5	0.13
B-4	6.5	*	IT-4	5.0	1.50
B-5	31.5	23'			
B-6	31.5	*			

TAX LOTS 500 & 600 LOCATED IN THE NW 1/4 OF SECTION 19, T.1N., R.1W., W.M. WASHINGTON COUNTY, OREGON

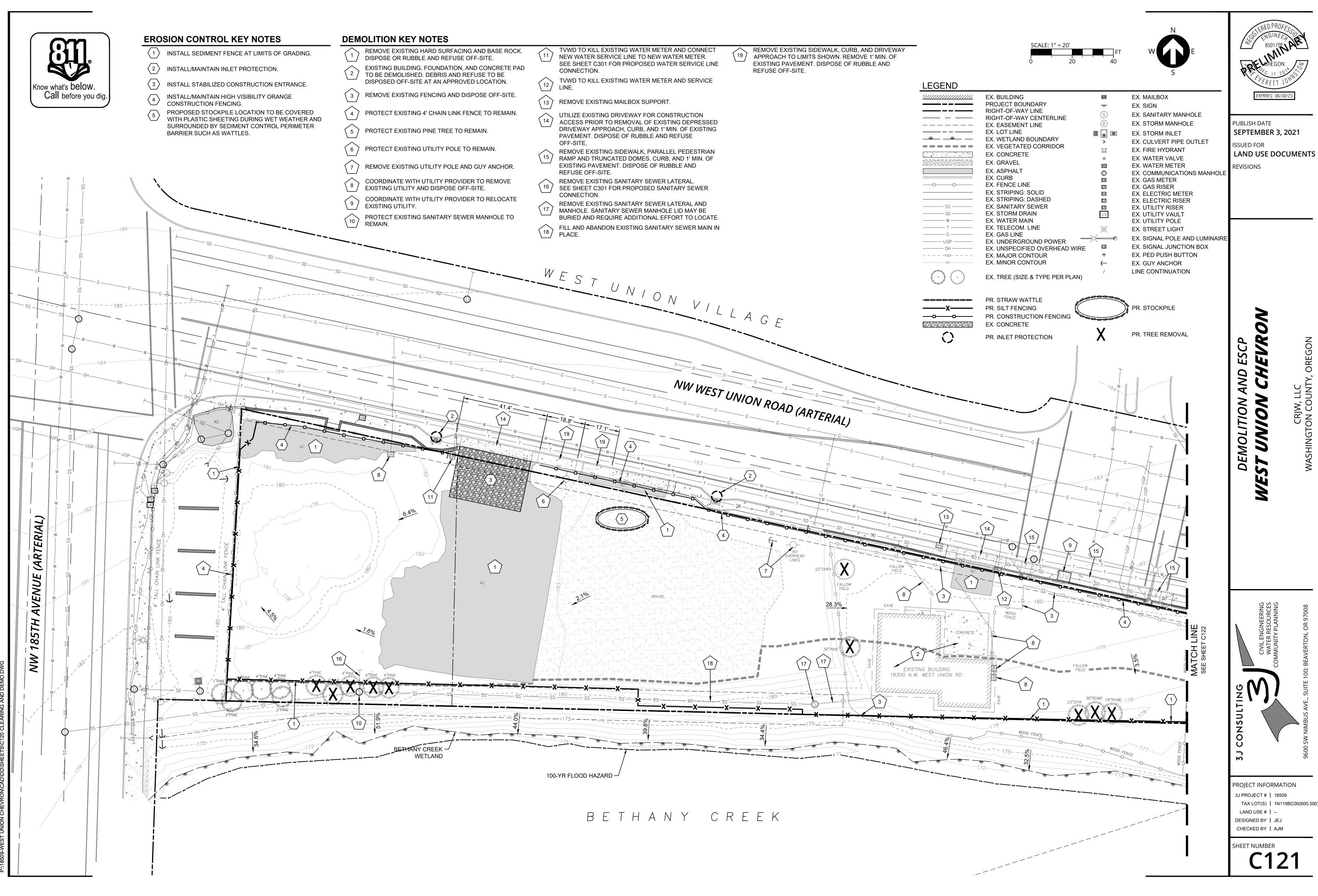


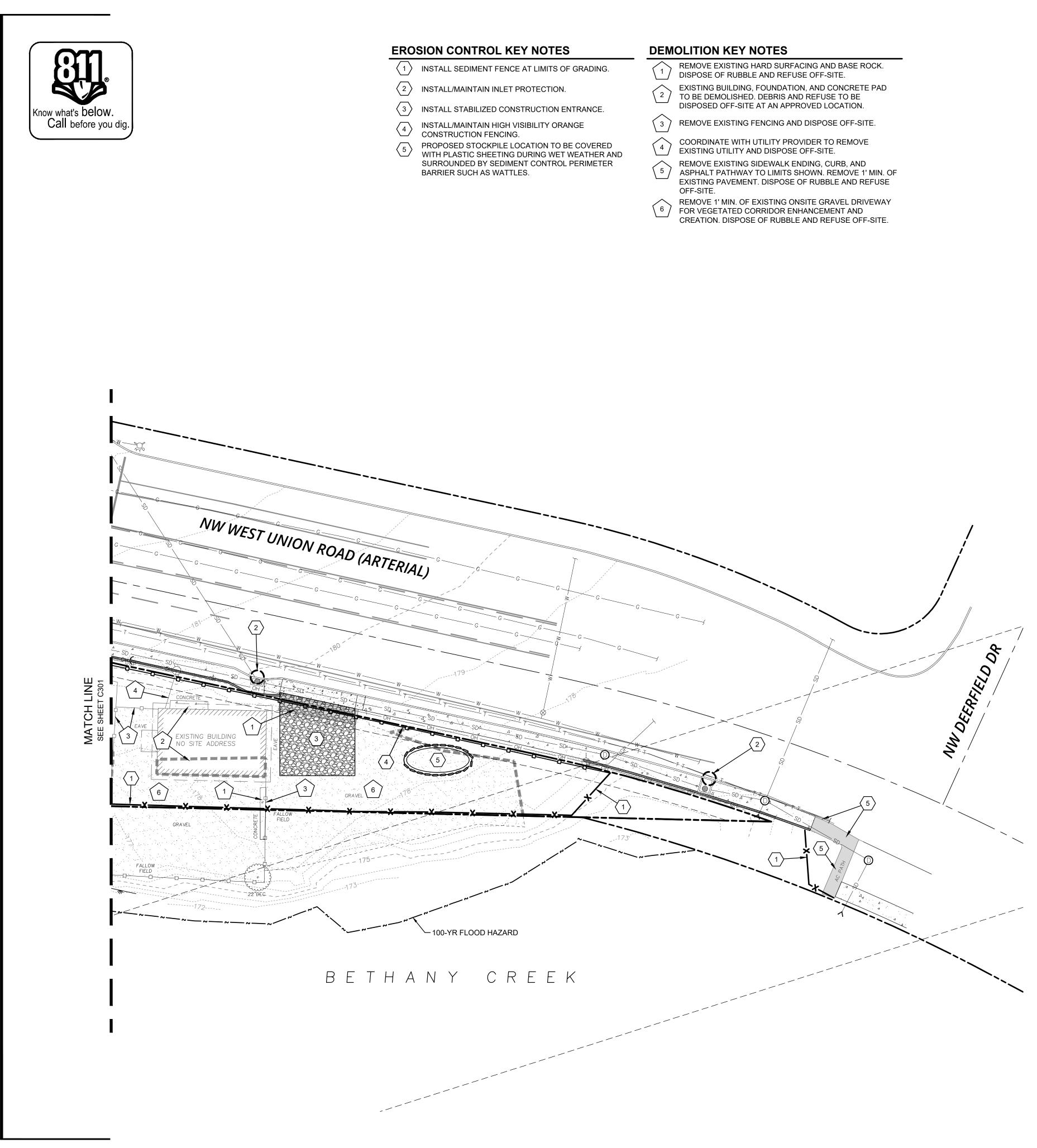
gon

LAND USE # 📔 --DESIGNED BY | JEJ CHECKED BY AJM

SHEET NUMBER

C101





GRADING.	

LEGEND

aulturu,

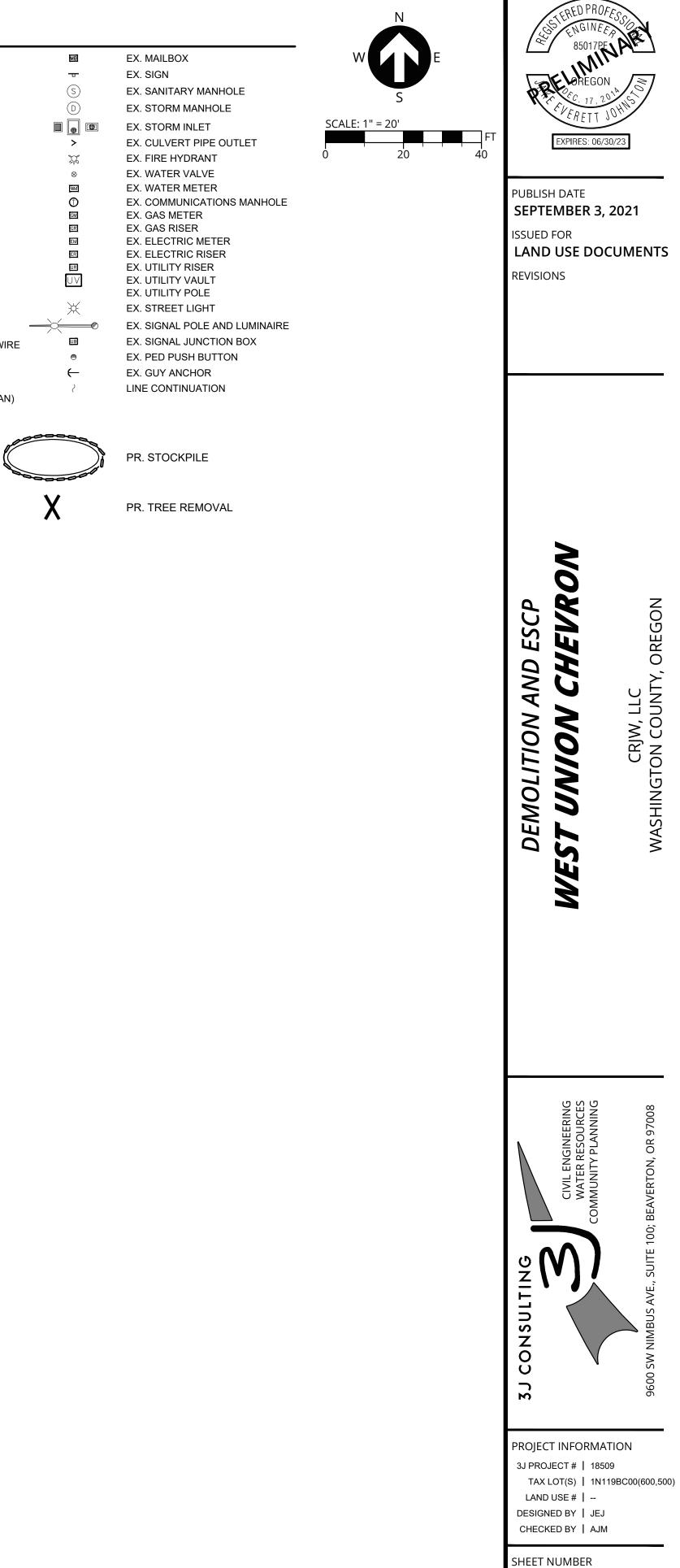
<u>/////////////////////////////////////</u>	EX. BUILDING
	PROJECT BOUNDARY
	RIGHT-OF-WAY LINE
	RIGHT-OF-WAY CENTERLINE
	EX. EASEMENT LINE
	EX. LOT LINE
	EX. WETLAND BOUNDARY
	EX. VEGETATED CORRIDOR
	EX. CONCRETE
NERSE SERVICE	EX. GRAVEL
	EX. ASPHALT
	EX. CURB
	EX. FENCE LINE
	EX. STRIPING: SOLID
	EX. STRIPING: DASHED
SS	EX. SANITARY SEWER
SD	EX. STORM DRAIN
W	EX. WATER MAIN
T	EX. TELECOM. LINE
G	EX. GAS LINE
	EX. UNDERGROUND POWER
OH	EX. UNSPECIFIED OVERHEAD W
100	EX. MAJOR CONTOUR
92	EX. MINOR CONTOUR

EX. TREE (SIZE & TYPE PER PLAN)

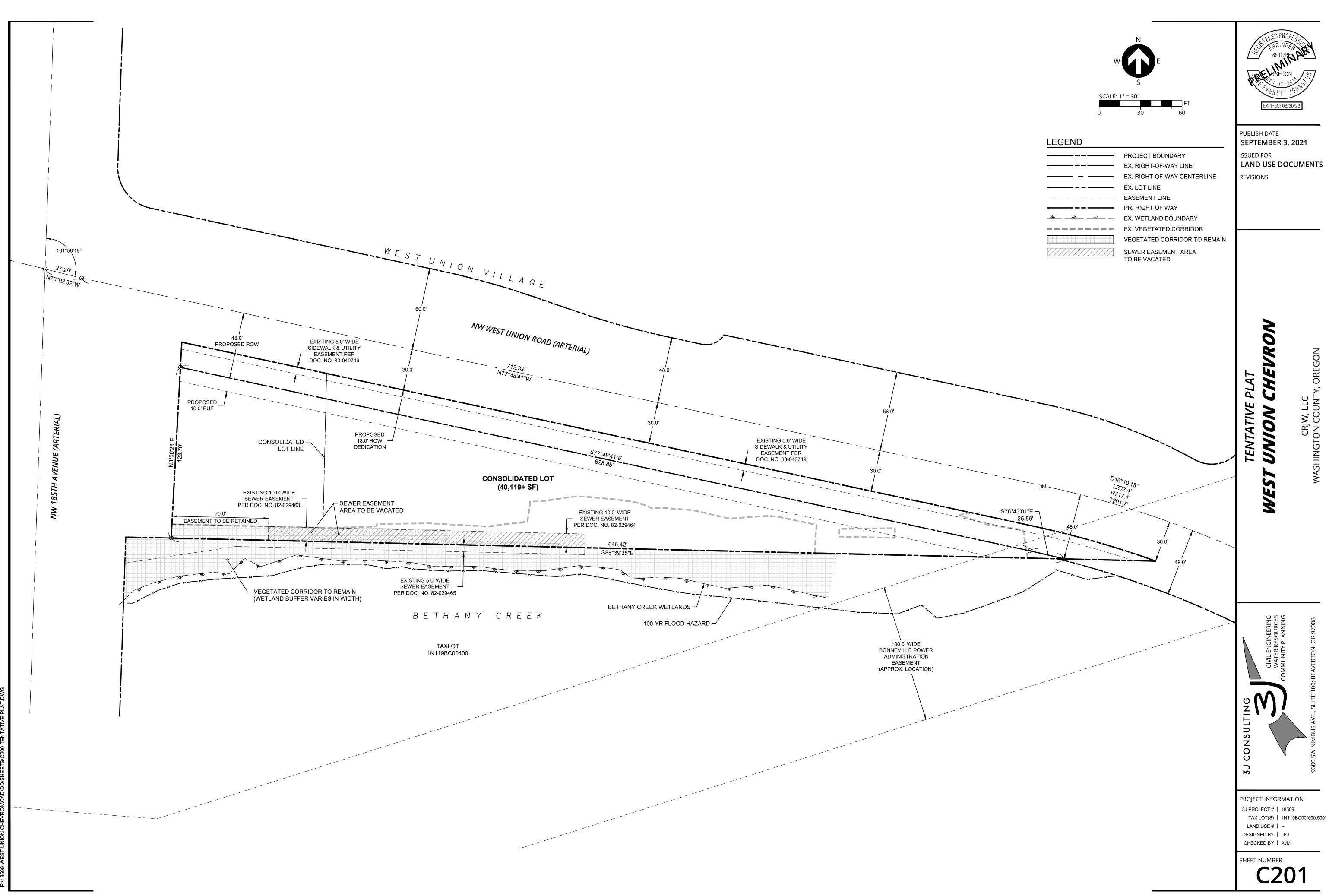
	PR. STRAW WATTLE
X	PR. SILT FENCING
OO	PR. CONSTRUCTION FENCING
	EX. CONCRETE

 \bigcirc

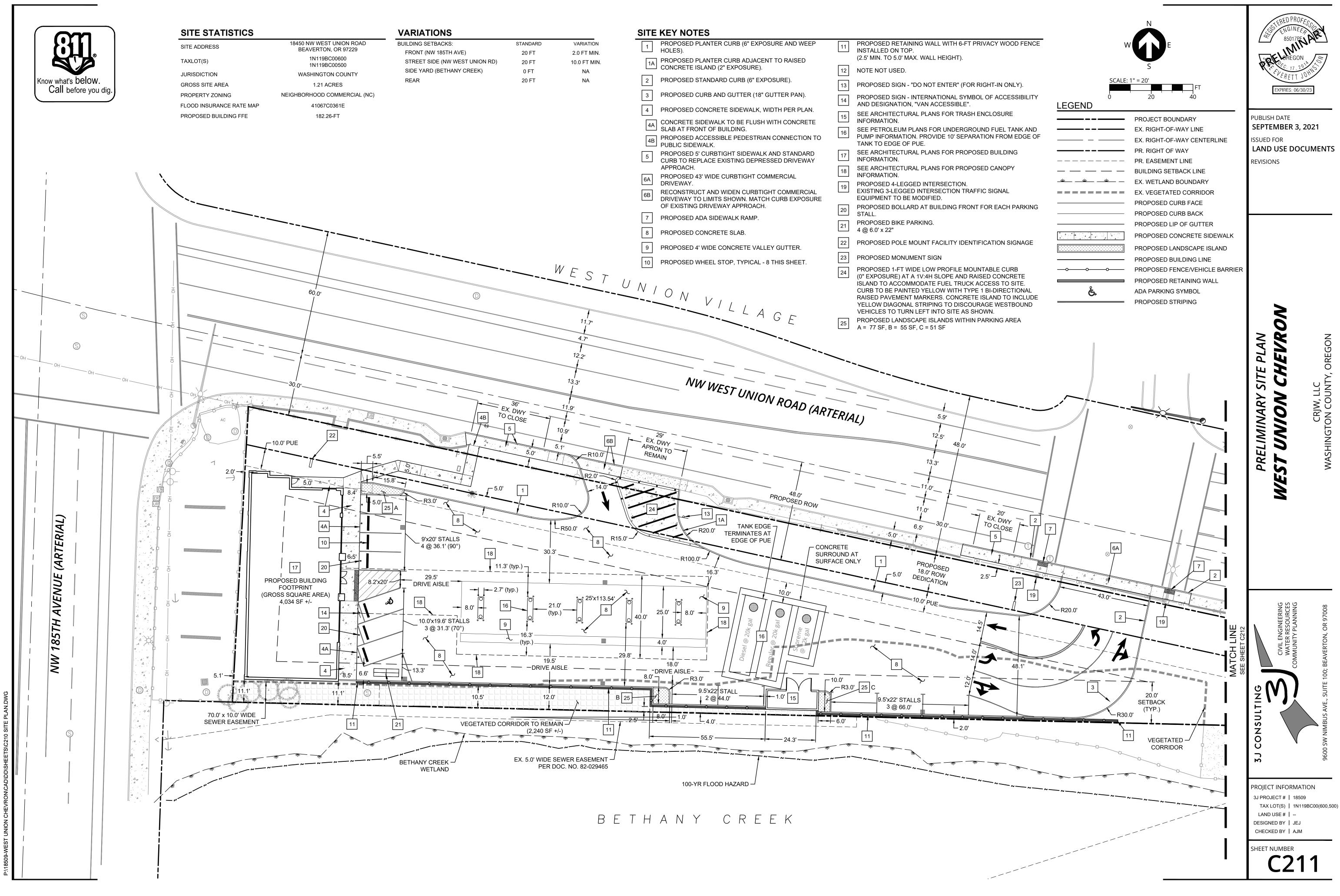
PR. INLET PROTECTION

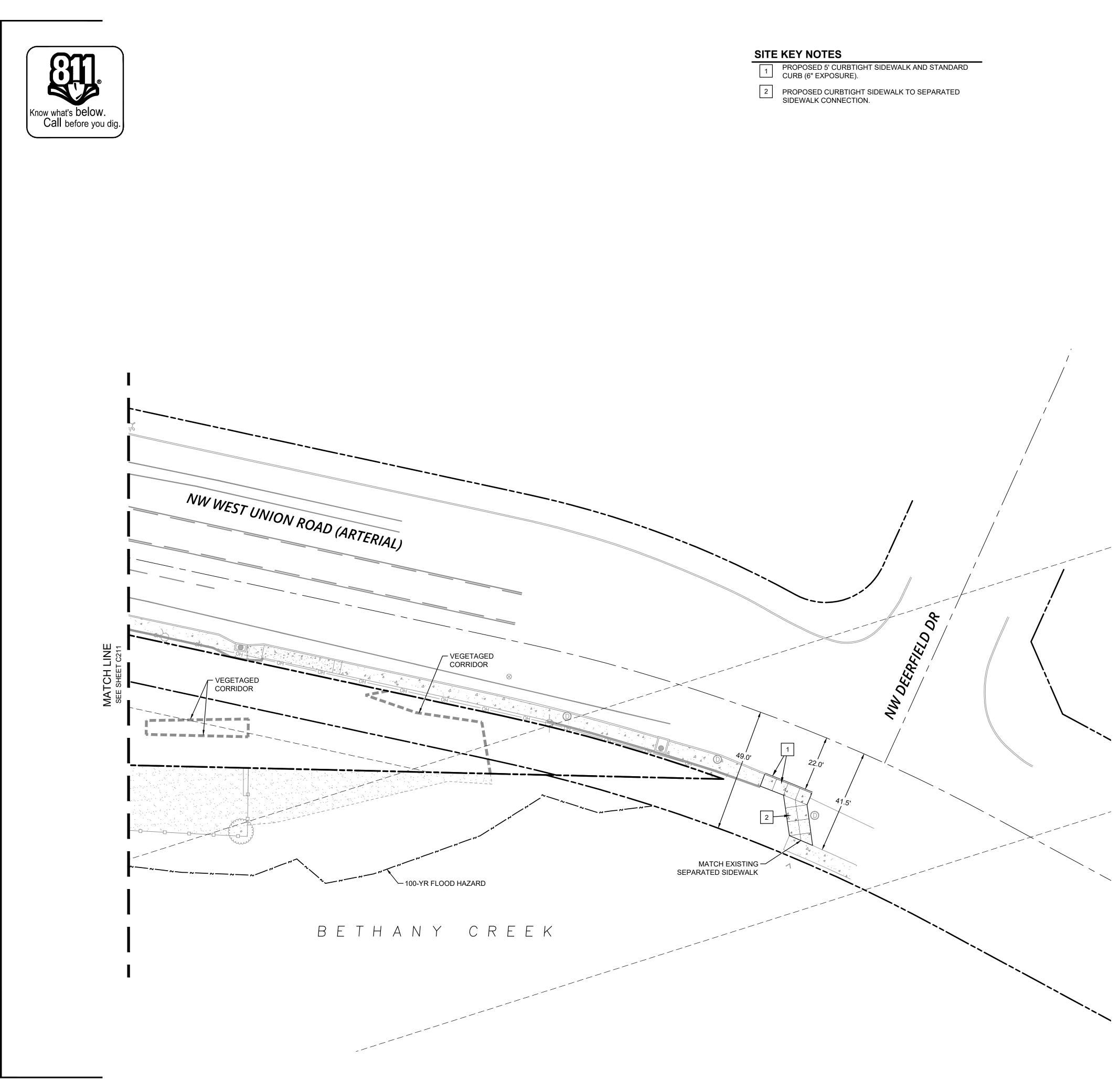


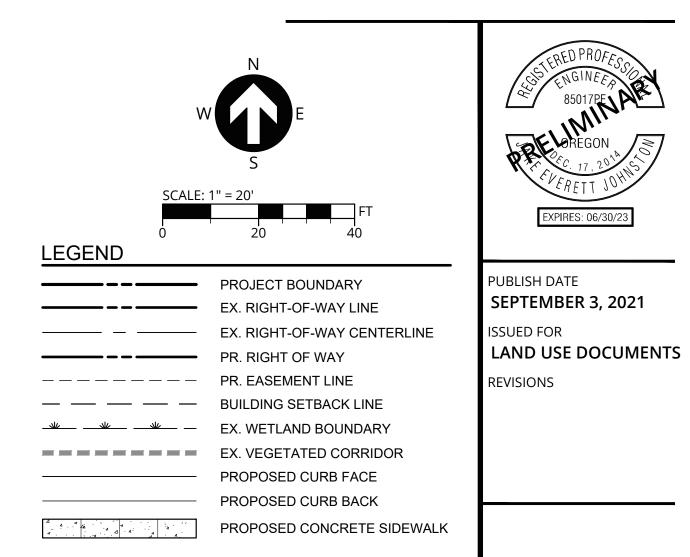
C122



8600 MEST I INION CHEVPONICAD/IDD/SHEETS/C300 TENTATIVE BI AT I




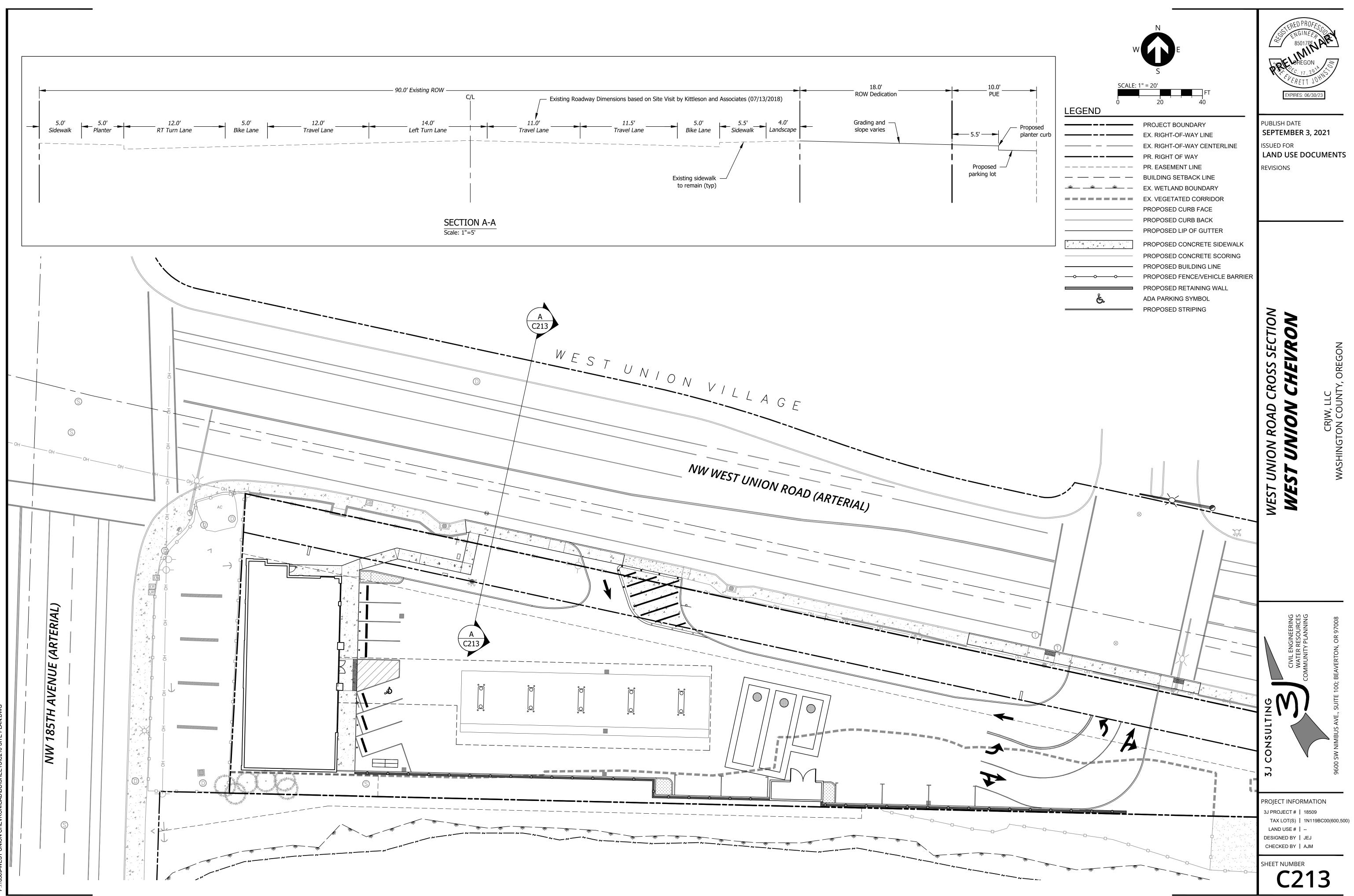




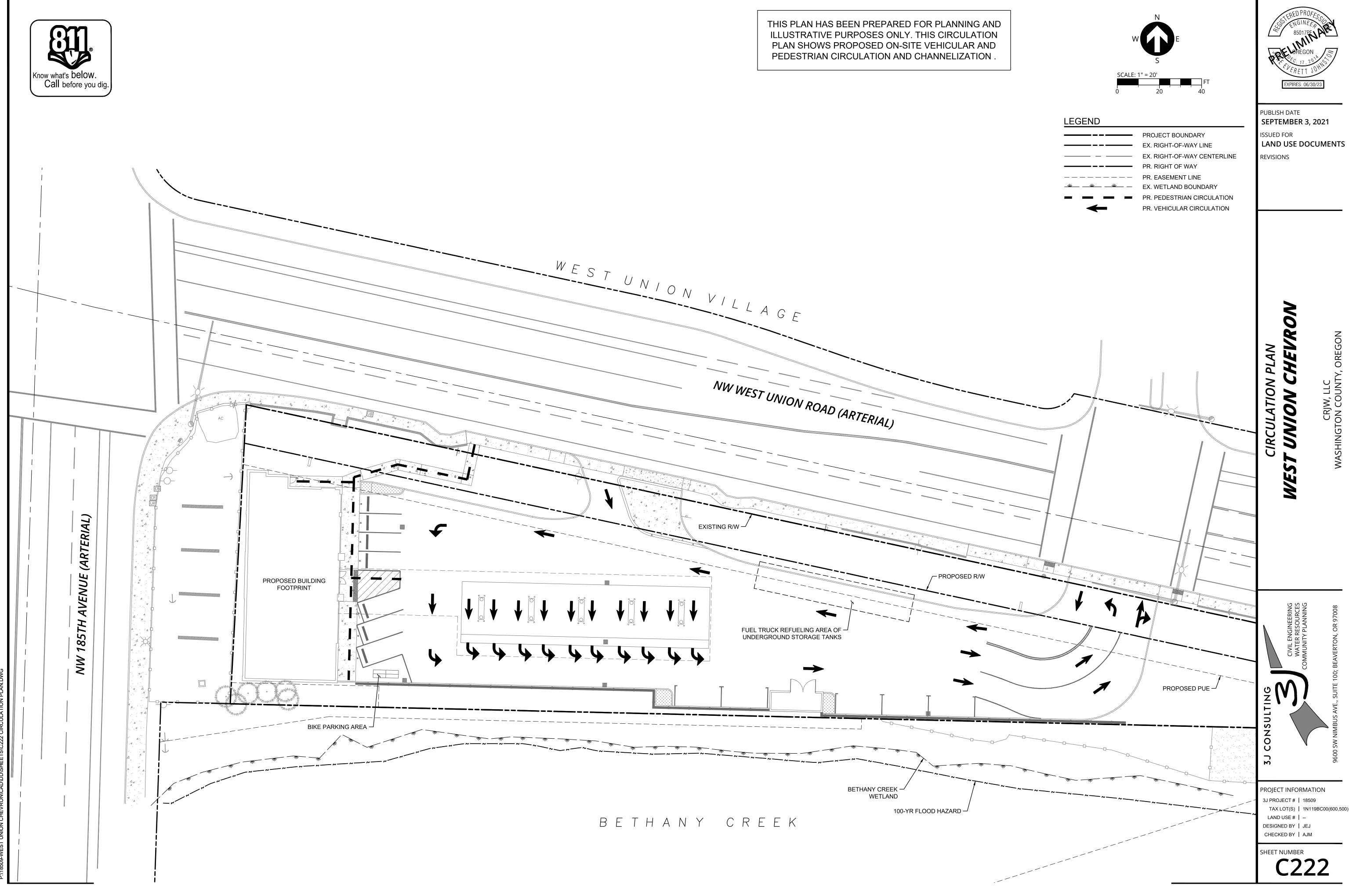
CRJW, LLC WASHINGTON COUNTY, OREGON

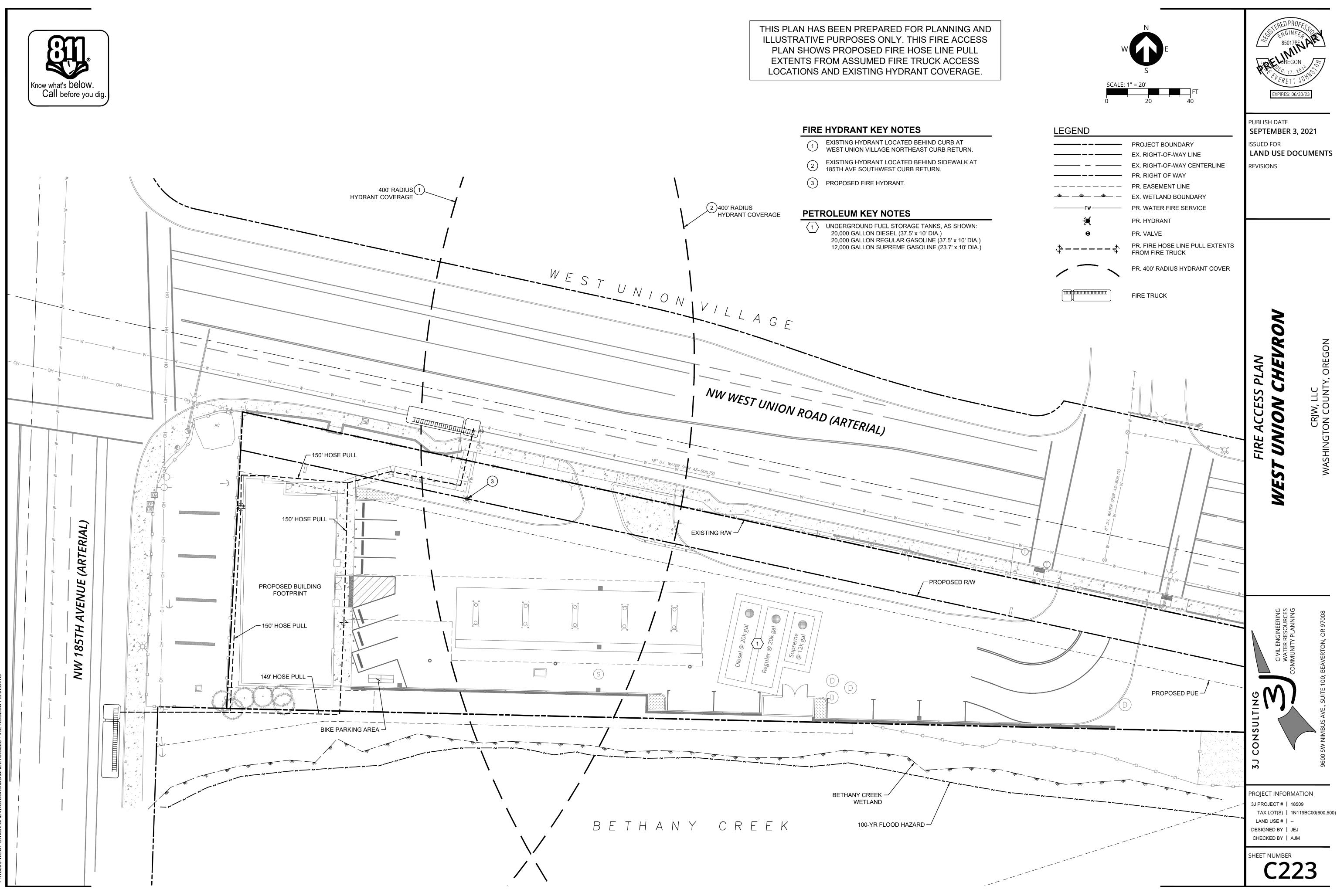
CHEVRON PRELIMINARY SITE PLAN NOIND LS 3

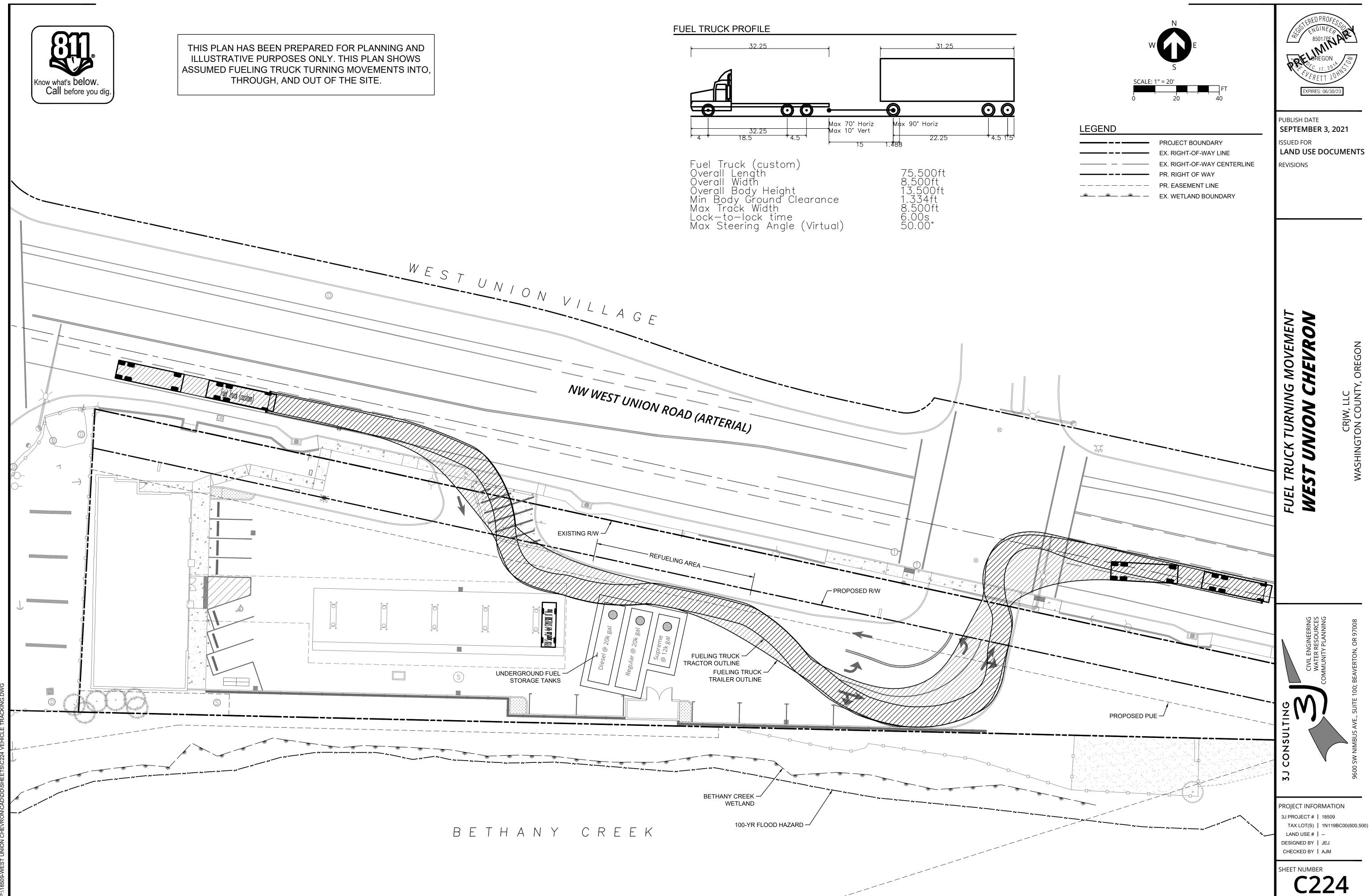




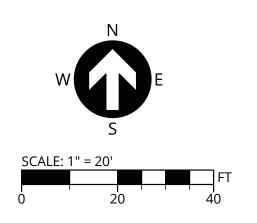
X18509-WEST UNION CHEVRON/CAD/DD/SHEETS/C210 SITE PLAN.DWC





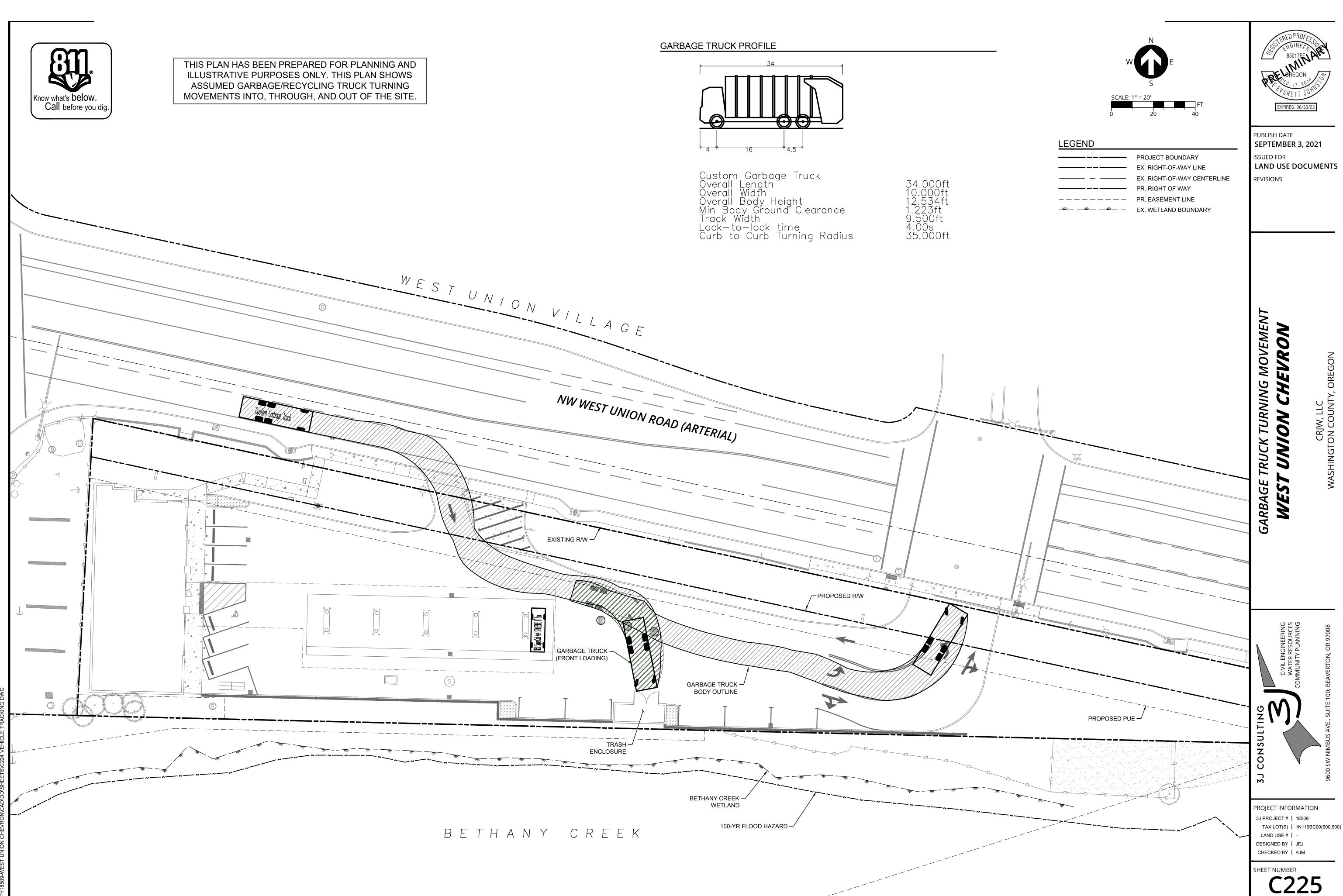


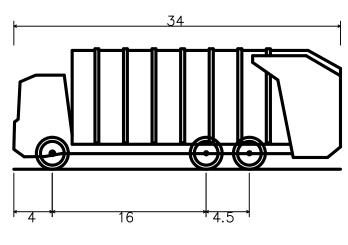




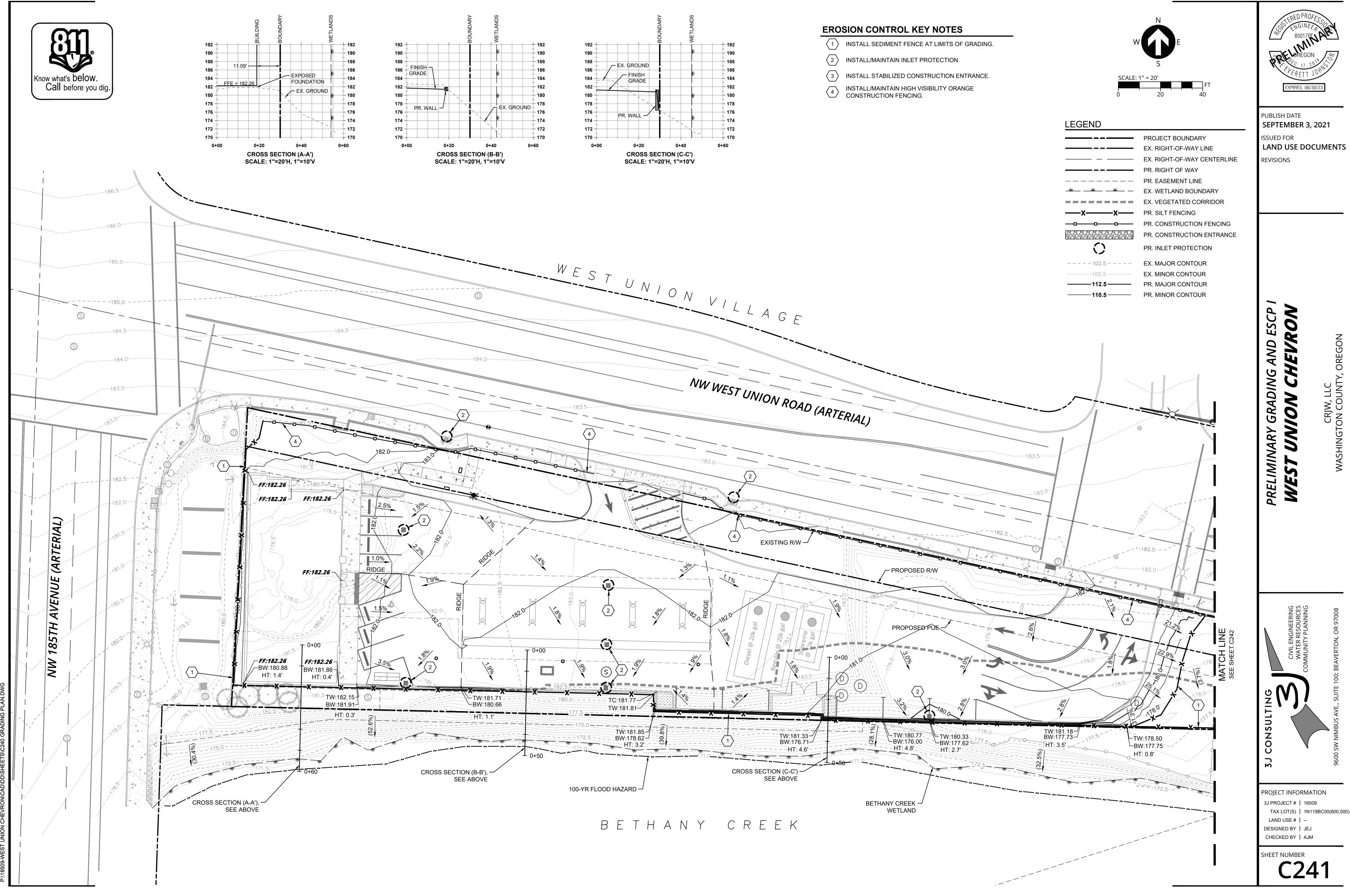


 PROJECT BOUNDARY
 EX. RIGHT-OF-WAY LINE
 EX. RIGHT-OF-WAY CENTERLINE
 PR. RIGHT OF WAY
 PR. EASEMENT LINE
 EX. WETLAND BOUNDARY



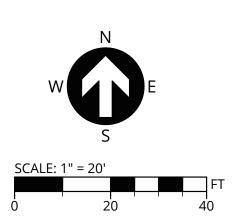






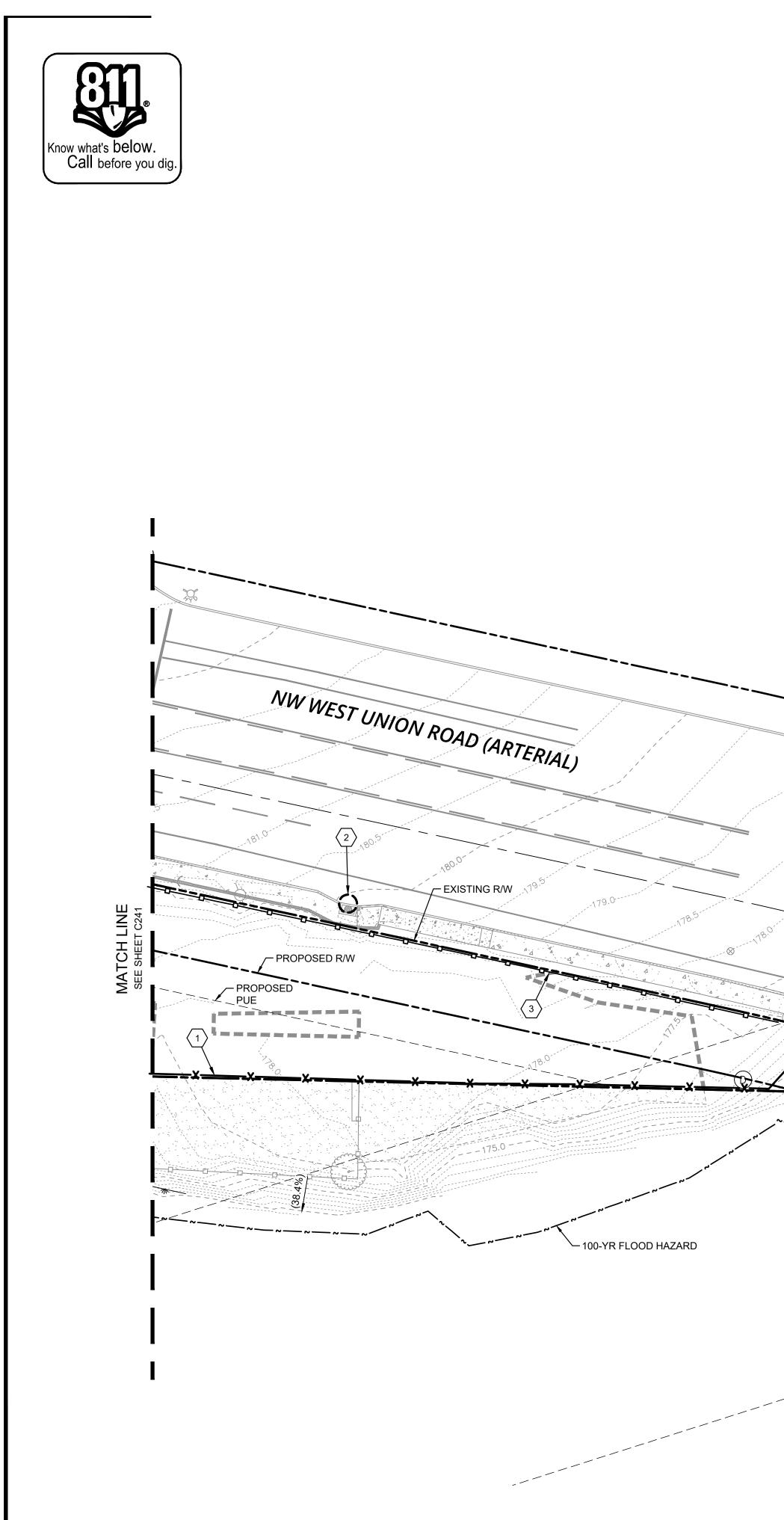








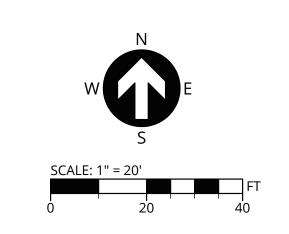
		¥
—x		—x—
—o—		o
	\odot	I
	- 102.5	5
		5
	—112.	5




EROSION CONTROL KEY NOTES

- $\langle 1 \rangle$ INSTALL SEDIMENT FENCE AT LIMITS OF GRADING.
- INSTALL/MAINTAIN INLET PROTECTION. $\langle 2 \rangle$
- INSTALL/MAINTAIN HIGH VISIBILITY ORANGE CONSTRUCTION FENCING. $\langle 3 \rangle$

WW OFEREIELD DP






LEGEND


<u></u>
vv
xx
—XX

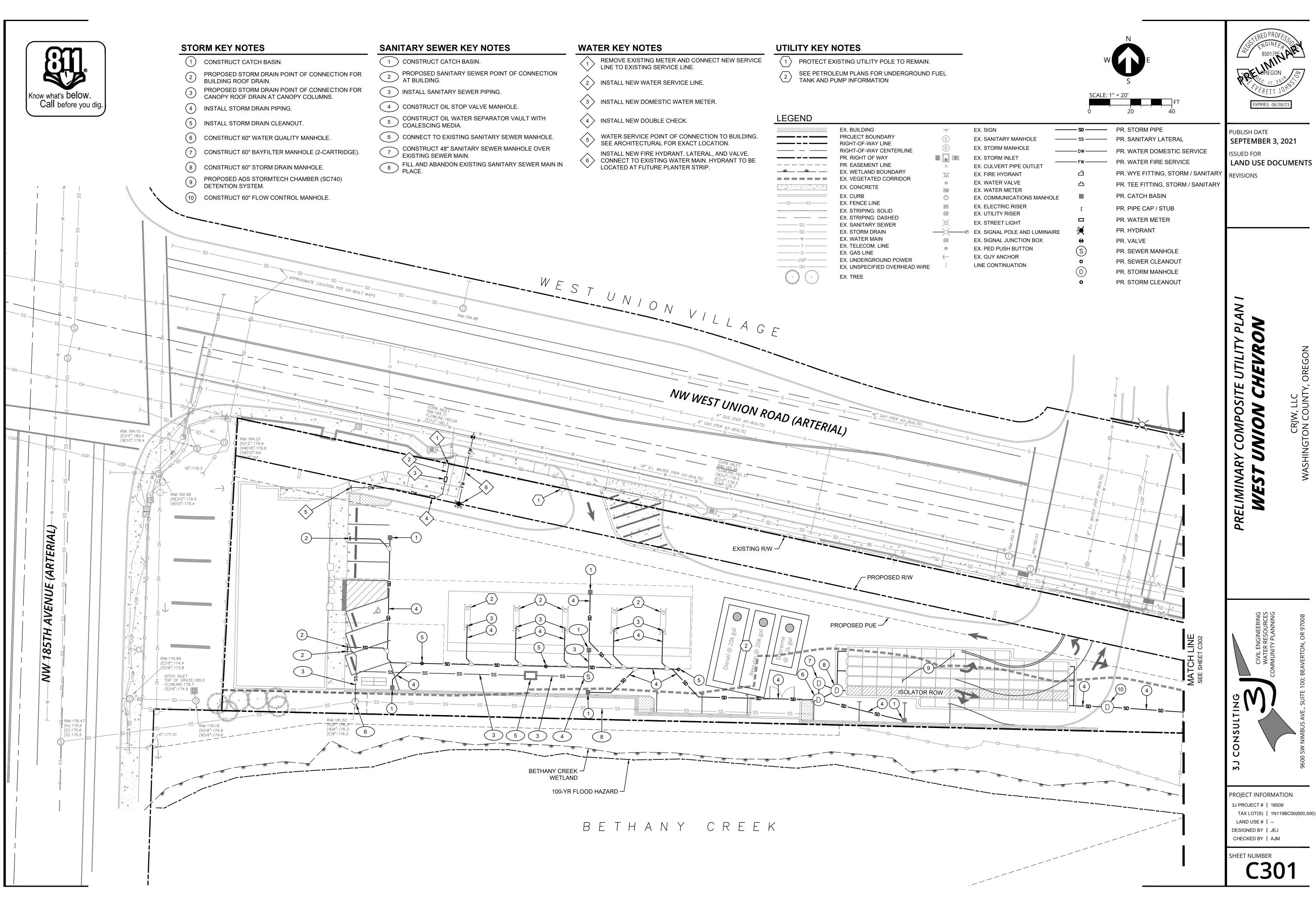
- PROJECT BOUNDARY EX. RIGHT-OF-WAY LINE EX. RIGHT-OF-WAY CENTERLINE PR. RIGHT OF WAY PR. EASEMENT LINE EX. WETLAND BOUNDARY EX. VEGETATED CORRIDOR PR. SILT FENCING PR. CONSTRUCTION FENCING
- PR. CONSTRUCTION ENTRANCE
- PR. INLET PROTECTION
- EX. MAJOR CONTOUR EX. MINOR CONTOUR



PRELIMINARY GRADING AND ESCP II WEST UNION CHEVRON

CRJW, LLC WASHINGTON COUNTY, OREGON



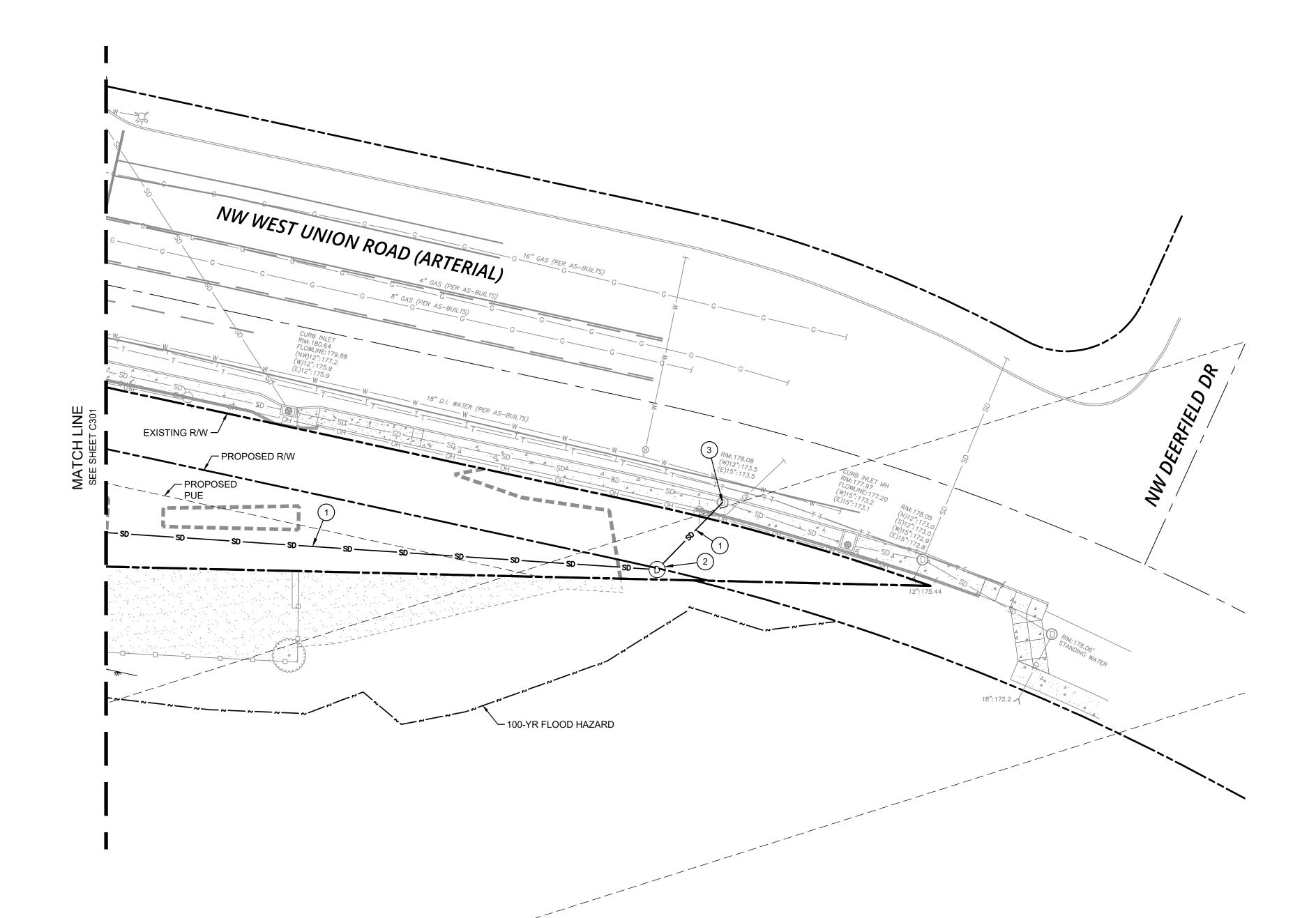


	EX. BUILDING PROJECT BOUNDARY RIGHT-OF-WAY LINE RIGHT-OF-WAY CENTERLINE PR. RIGHT OF WAY PR. EASEMENT LINE EX. WETLAND BOUNDARY EX. VEGETATED CORRIDOR	
	EX. CONCRETE	⊗ ₩M]
	EX. CURB	Ū.
0	EX. FENCE LINE	ER
	EX. STRIPING: SOLID	
	EX. STRIPING: DASHED	
SS	EX. SANITARY SEWER	X
SD	EX. STORM DRAIN	
W	EX. WATER MAIN	UB
T	EX. TELECOM. LINE	•
G	EX. GAS LINE	0
UGP	EX. UNDERGROUND POWER	\leftarrow
OH	EX. UNSPECIFIED OVERHEAD WIRE	2
An in the second	EX. TREE	



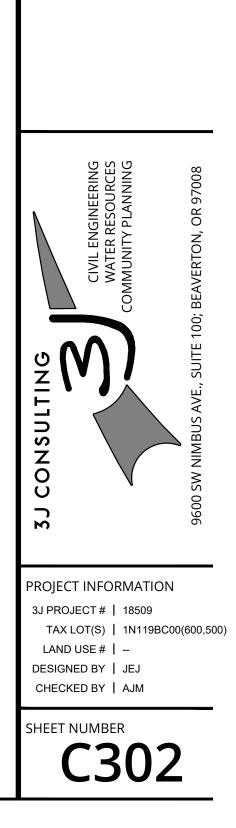
STORM KEY NOTES

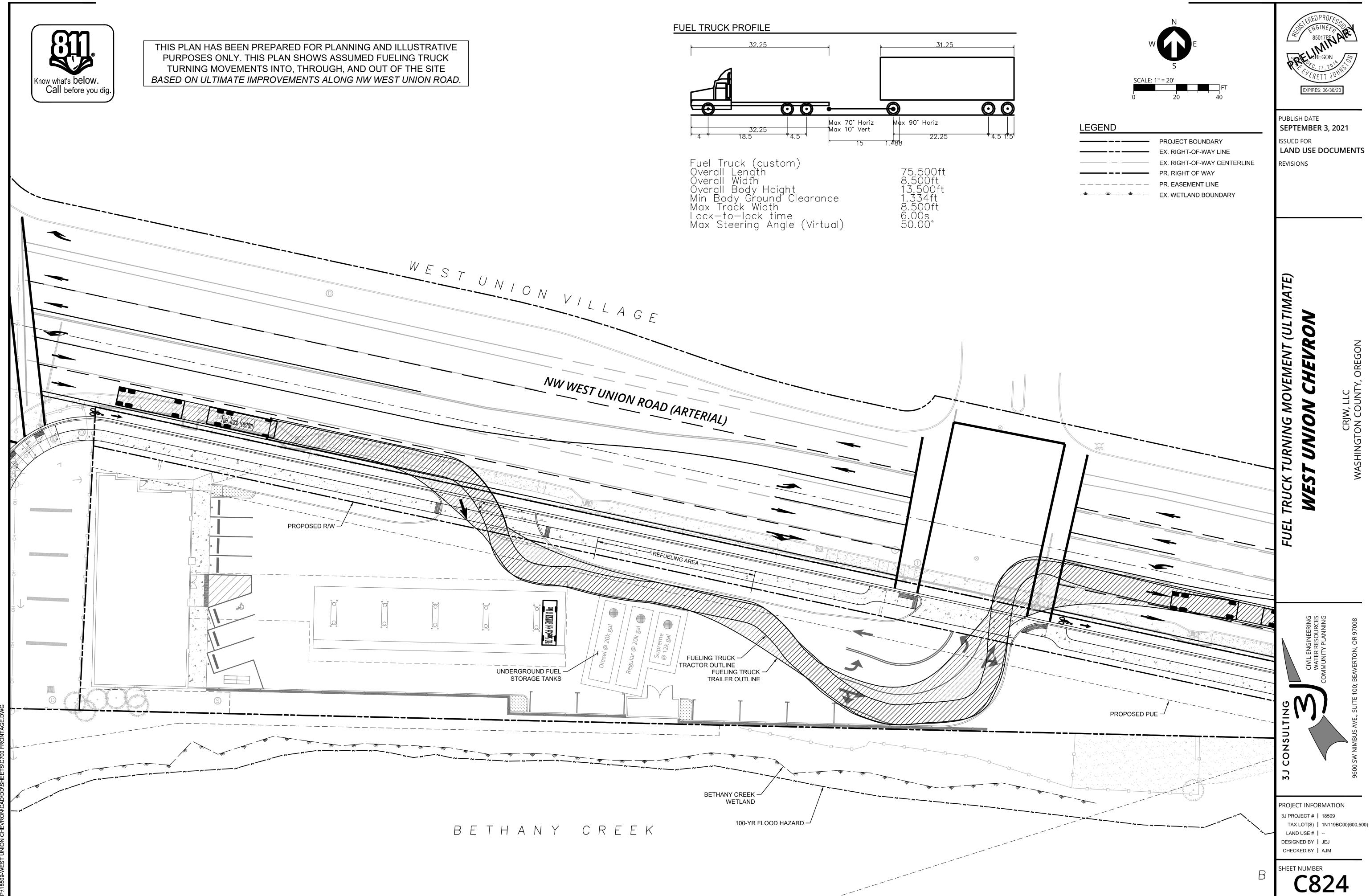
- (1) INSTALL STORM DRAIN PIPING.
- (2) CONSTRUCT 48" STORM MANHOLE.
- 3 CONNECT TO EXISTING SHALLOW STORM MANHOLE.



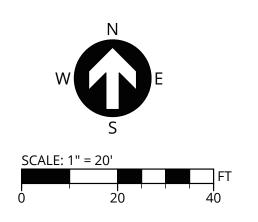
		DED DROF
	WWESE	ENGINEES 85017PE
	SCALE: 1" = 20'	ERETT JOHNS
LEGEND	FT 0 20 40	EXPIRES: 06/30/23
	EX. BUILDING PROJECT BOUNDARY RIGHT-OF-WAY LINE RIGHT-OF-WAY CENTERLINE PR. RIGHT OF WAY	PUBLISH DATE SEPTEMBER 3, 2021 ISSUED FOR
	PR. EASEMENT LINE EX. CONCRETE EX. GRAVEL EX. VEGETATED CORRIDOR EX. CURB	LAND USE DOCUMENTS REVISIONS
	EX. FENCE LINE EX. STRIPING: SOLID	
SD W T G UGP	EX. STRIPING: DASHED EX. STORM DRAIN EX. WATER MAIN EX. TELECOM. LINE EX. GAS LINE EX. UNDERGROUND POWER	
OH	EX. UNSPECIFIED OVERHEAD WIRE EX. TREE	
S D	EX. SANITARY MANHOLE EX. STORM MANHOLE	
	EX. STORM INLET EX. CULVERT PIPE OUTLET	
~ \\\\\\\\\\\\\\\\\\\\\\\\\\\\\\\\\\\\	EX. FIRE HYDRANT EX. WATER VALVE	
~ ~	EX. GUY ANCHOR LINE CONTINUATION	
SD	PR. STORM PIPE	
	PR. STORM MANHOLE	PRELIMINARY COMPOSITE UTILITY PLAN II WEST UNION CHEVRON CRIW, LLC CRIW, LLC MASHINGTON COUNTY, OREGON
		PR





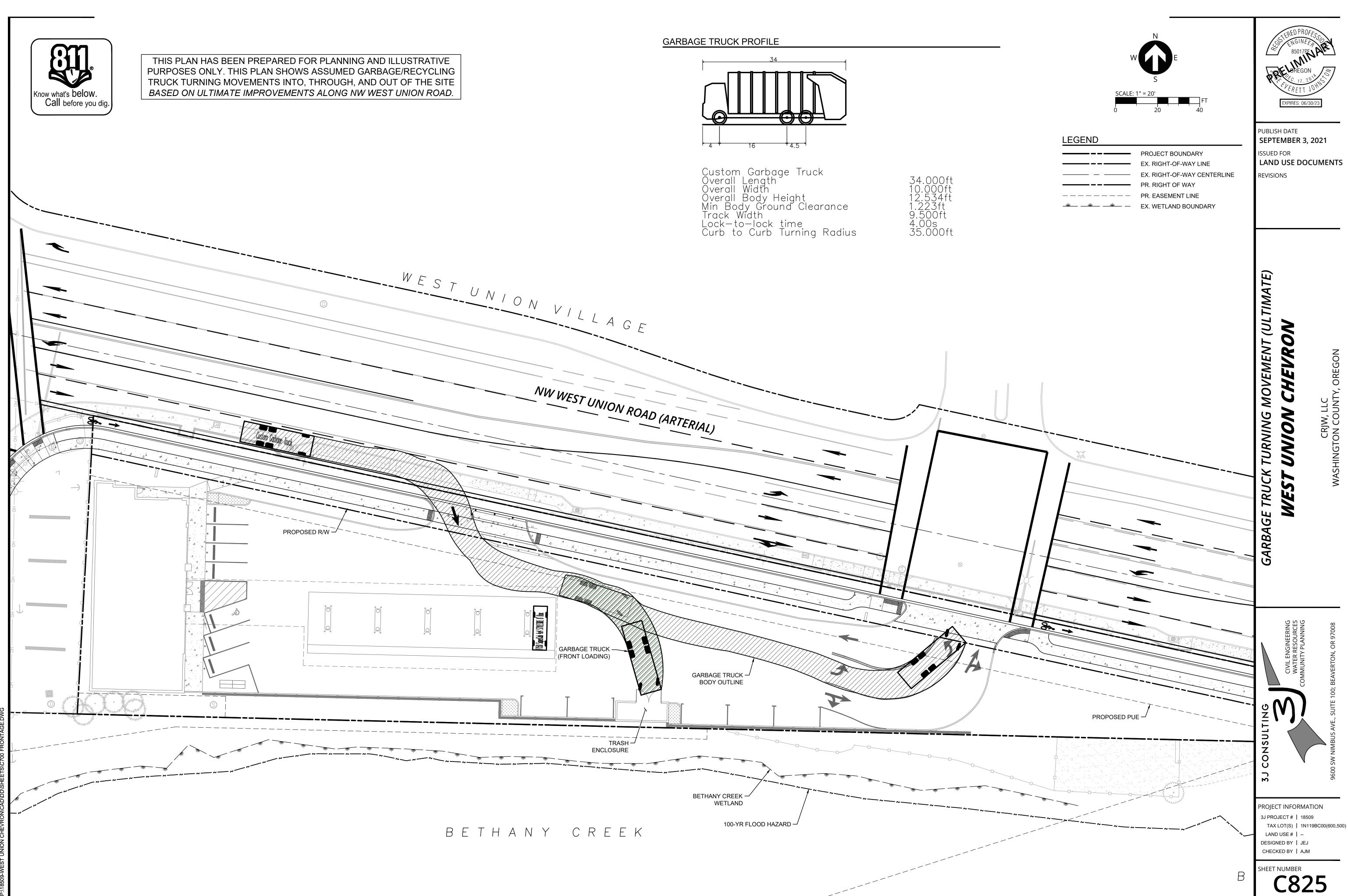


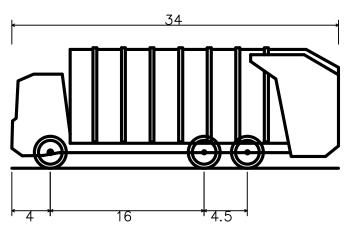




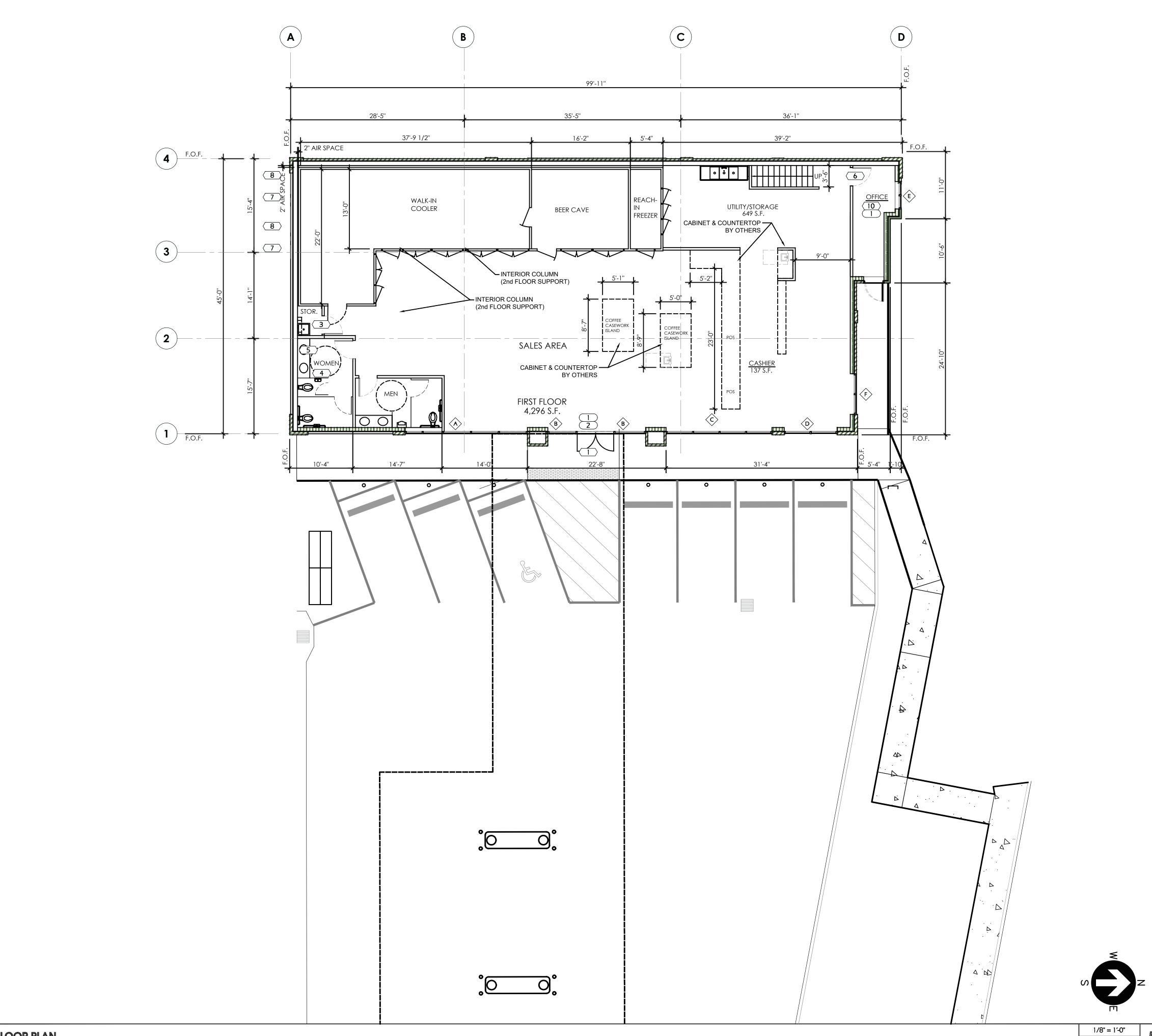


 PROJECT BOUNDARY
 EX. RIGHT-OF-WAY LINE
 EX. RIGHT-OF-WAY CENTERLINE
 PR. RIGHT OF WAY
 PR. EASEMENT LINE
 EX. WETLAND BOUNDARY

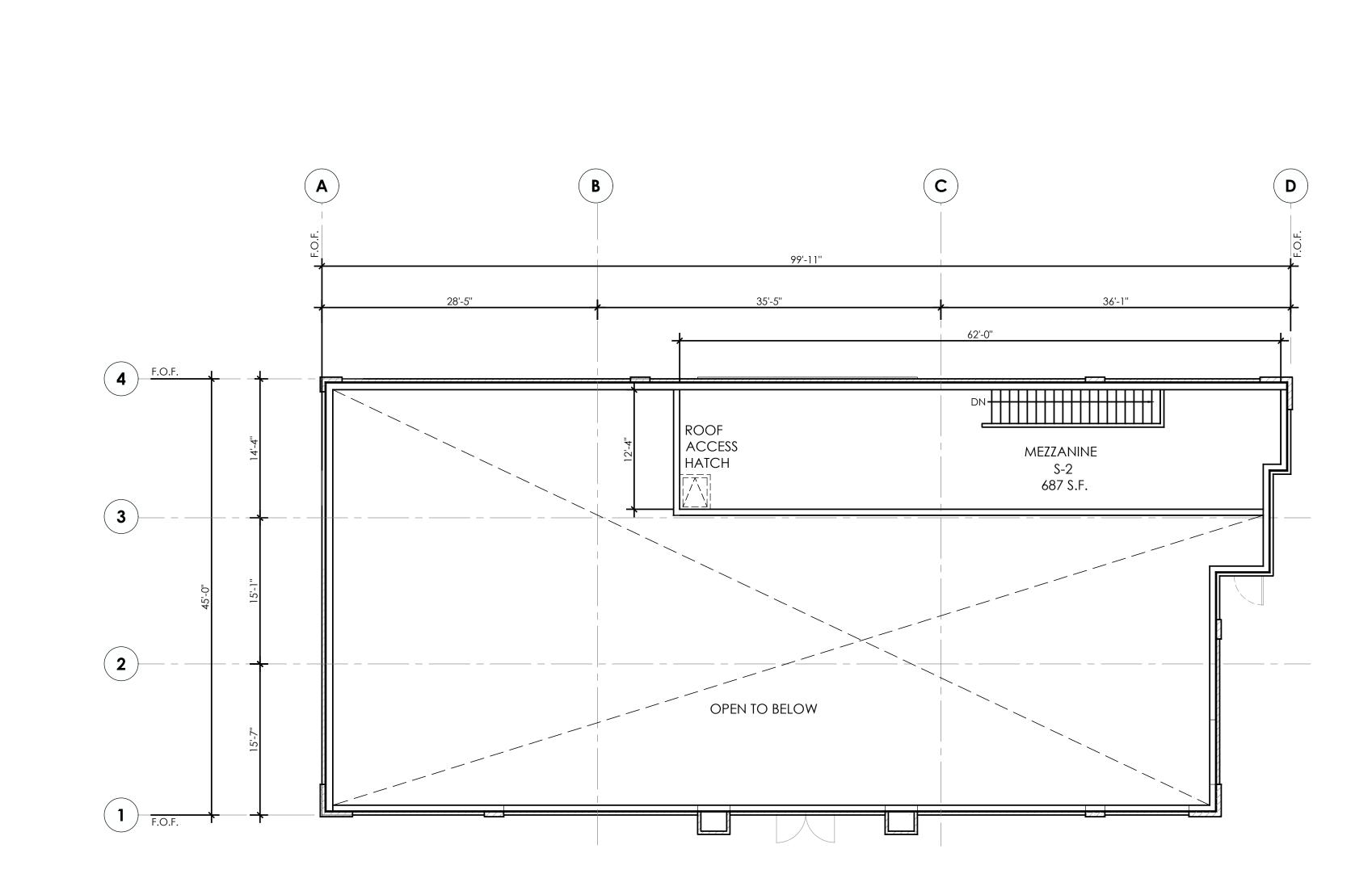








X KEYNOTE DESC	CRIPTION			McCRACKEN,		
1. ALL DOORS IN THE MEANS OF EGRESS SHALL BE OPENABLE FROM THE EGRESS SIDE WITHOUT THE USE OF A KEY OR ANY SPECIAL KNOWLEDGE OR EFFORT; THE UNLATCHING				ARCHITECT Program Management • Permitting		
OF ANY DOOR SHALL NOT REQUIRE MORE THAN ONE OPERATION. NO MORE THAN 5LBS OF PRESSURE TO OPERATE.				219 SE 12th Street		
2. FOR GROUP M OCCUPANCY, KEY-OPERATED LOCKING DEVICES, FROM THE EGRESS SIDE MAY BE USED ON THE MAIN EXTERIOR DOORS PROVIDED;				Suite 202 couver, WA 98683		
B. THERE	OCKING DEVICE IS READILY DISTINGUISHABLE LOCK E IS A READILY VISIBLE SIGN ON OR ADJACENT TO TH R SHALL REMAIN UNLOCKED WHEN BUILDING IS OM	HE DOOR STATING "THIS	F	ITACT: MARTIN D. LAKEY HONE: 360.719.1952 MLAKEY@PMDGINC.COM		
C. THIS S BACK	ign shall be in letters not less than 1 inch F Ground; and;	HIGH ON A CONTRASTING				
	JSE OF THIS EXCEPTION MAY BE REVOKED BY THE E FOR DUE CAUSE.	SUILDING OFFICIAL AT ANY				
			SEAL:			
			PRF	LIMINARY -		
				FOR		
				NSTRUCTION		
		-	-			
CONSTRUCTIO	ON PLAN KEYNOTES	3	-			
				\bigcirc		
			ш	\square		
			SERVE	ROAI		
				229 229		
			–			
			FAS			
			–	O S C O		
			0	$\angle \square \angle \bigcirc$		
			N	N N N N N N N N N N N N N N N N N N N		
			B	STO N N N		
			LSB	50 SH LSI		
NOT USED		- 2] ╉	84 84 HIL		
KEY	DESCRIPTION	-		->		
	(N) EXTERIOR WALL CLADDING - MASONRY (BRICI	(OR STONE AS OCCURS)	REV DATE	DESCRIPTION		
	(N) EXTERIOR WALL - 1 HOUR RATED					
	(N) EXTERIOR WALL - 2 HOUR RATED (N) INTERIOR PARTITION - NOT RATED		-			
			DRAWN BY:	XXX		
			CHECKED B			
				HV18022.0		
			SHEET NA/			
				GROUND OOR PLAN		
		_		ABER:		
WALL LEGEND		¶		yæ. I W		

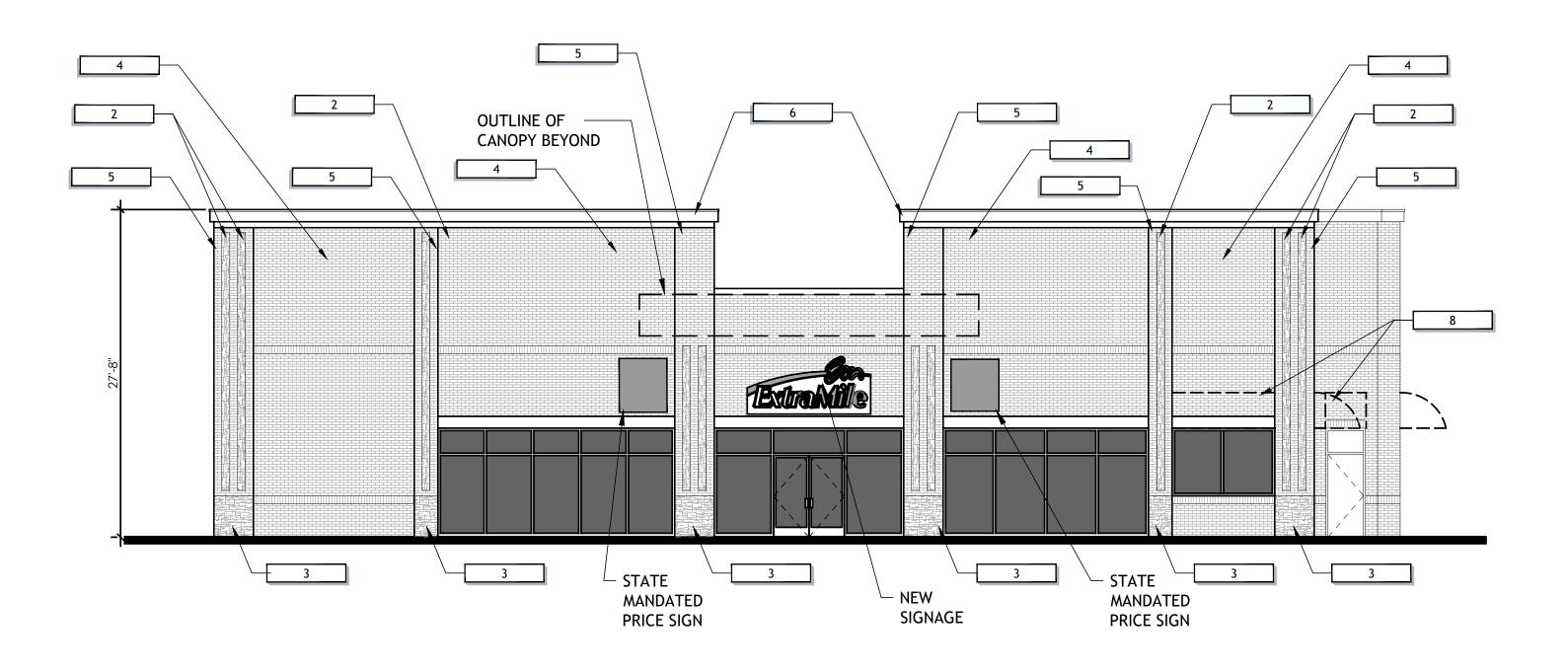


MEZZANINE FLOOR PLAN

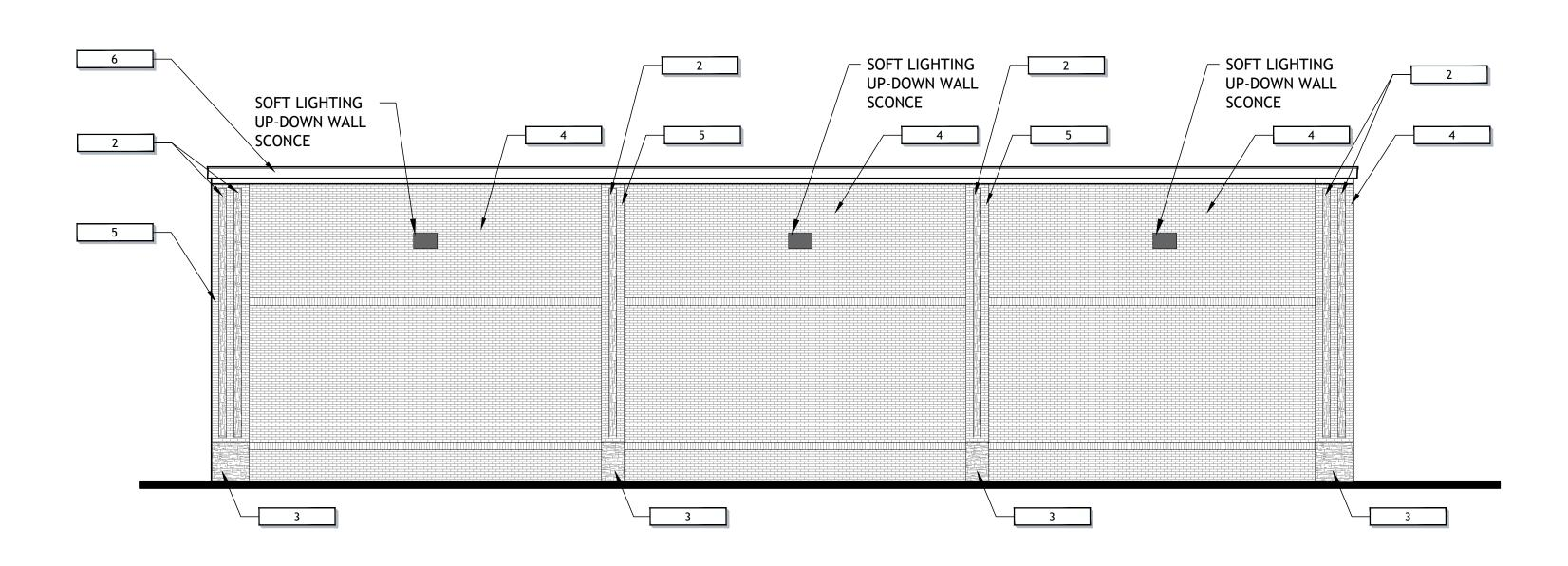
	X KEYNOTE DES	CRIPTION			KEN McCRACKEN,
	1. ALL DOORS IN THE MEANS OF EGRESS SHALL BE OPENABLE FROM THE EGRESS SIDE				ARCHITECT Architecture • Program Management • Permitting
	WITHOUT THE USE OF A KEY OR ANY SPECIAL KNOWLEDGE OR EFFORT; THE UNLATCHING OF ANY DOOR SHALL NOT REQUIRE MORE THAN ONE OPERATION. NO MORE THAN 5LBS OF PRESSURE TO OPERATE				
					16219 SE 12th Street Suite 202
	 FOR GROUP M OCCUPANCY, KEY-OPERATED LOCKING DEVICES, FROM THE EGRESS SIDE MAY BE USED ON THE MAIN EXTERIOR DOORS PROVIDED; A. THE LOCKING DEVICE IS READILY DISTINGUISHABLE LOCKED; AND; 				Vancouver, WA 98683 CONTACT: MARTIN D. LAKEY
	B. THERE	E IS A READILY VISIBLE SIGN ON OR ADJACEN R SHALL REMAIN UNLOCKED WHEN BUILDIN	IT TO THE DOOR STATING "THI	IS	PHONE: 360.719.1952 EMAIL: MLAKEY@PMDGINC.COM
	C. THIS S	GROUND; AND;		NG	
	D. THE L	JSE OF THIS EXCEPTION MAY BE REVOKED B FOR DUE CAUSE.	Y THE BUILDING OFFICIAL AT A	ANY	
					SEAL:
					PRELIMINARY -
					NOT FOR CONSTRUCTION
					CONSTRUCTION
					CONSULTANT:
	CONSTRUCTIO	on plan keynotes	-	3	
			-		
					ш 🗸
					ROAL
					X X
					Z3 Z Z Z Z
					B H ≥ 0 0 0
					SR ST C R C R C R C
					SBC N SI SBC N SI SC N SI SC N
					LL 45(45(
	NOT USED			2	
	KEY	DESCRIPTI	ON		
		(N) EXTERIOR WALL CLADDING - MASONR	Y (BRICK OR STONE AS OCCUR	S)	REV DATE DESCRIPTION
	······	(N) EXTERIOR WALL - 1 HOUR RATED			
		(N) EXTERIOR WALL - 2 HOUR RATED			
		(N) INTERIOR PARTITION - NOT RATED			
					DRAWN BY: XXX CHECKED BY: XXX
					ARCH. PROJECT NO.:
					CHV18022.0
					SHEET NAME:
:					MEZZANINE
					FLOOR PLAN
					SHEET NUMBER:
Allow a			-		
5	WALL LEGEND)		1	

S 1/8" = 1'-0"

5 WALL LEGEND

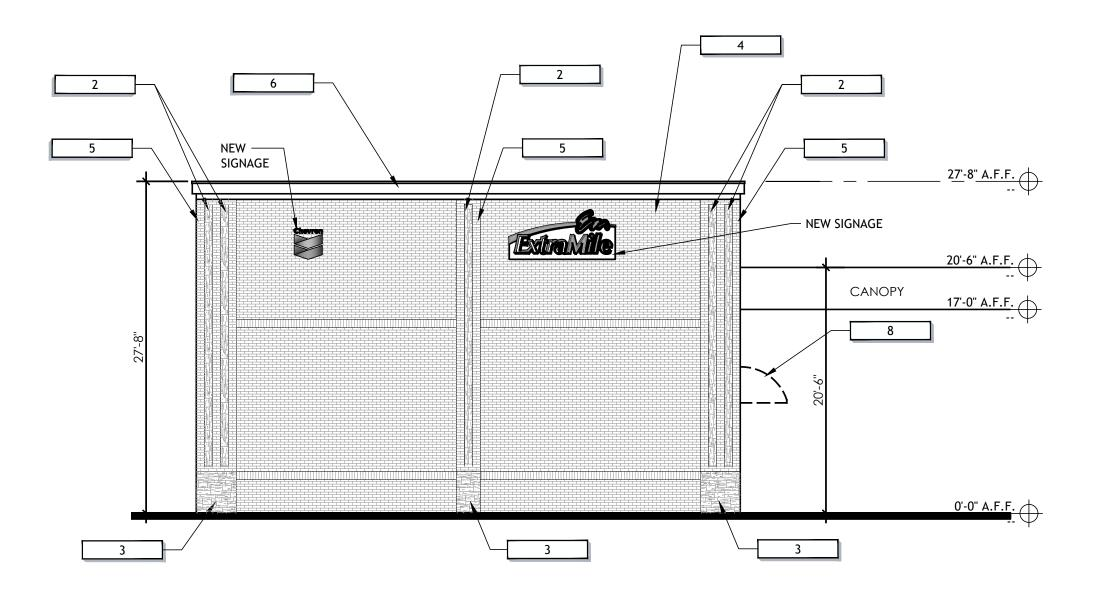


EAST ELEVATION

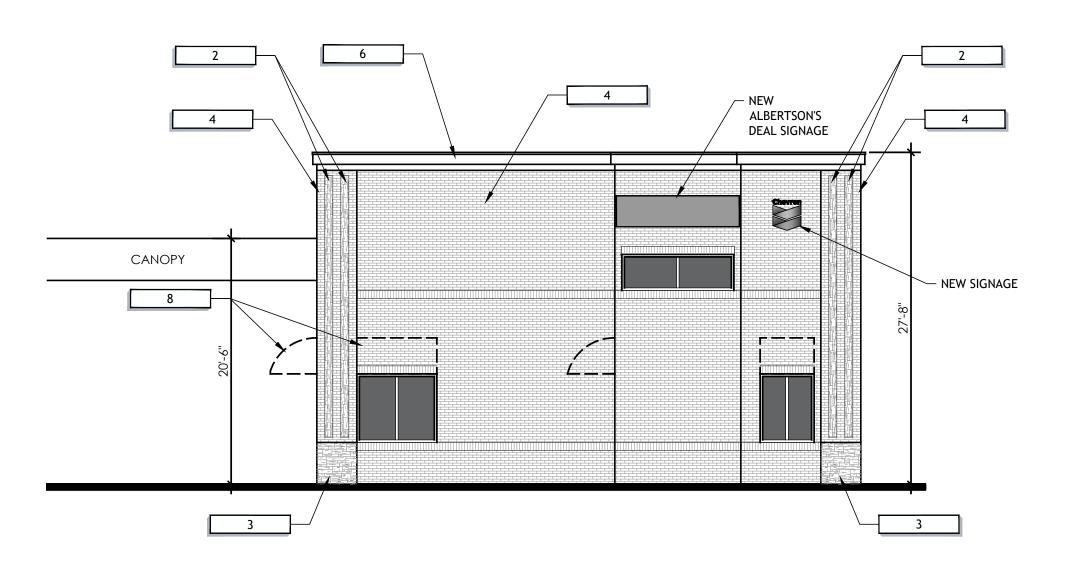




X	KEN McCRACKEN, ARCHITECT
	Architecture • Program Management • Permitting
	16219 SE 12th Street Suite 202
	Vancouver, WA 98683 CONTACT: MARTIN D. LAKEY PHONE: 360.719.1952
	EMAIL: MLAKEY@PMDGINC.COM
	SEAL:
	PRELIMINARY -
	NOT FOR CONSTRUCTION
	CONSULTANT:
NOTE: EXTERIOR SIGNAGE IS TO BE SUBMITTED, REVIEWED, AND APPROVED	
UNDER A SEPARATE PERMIT.	
EXTERIOR ELEVATION KEYNOTES 3	
X-X	ш 4
1. NOT USED	SERVE NN ROAD ITY 29
2. CULTURED STONE: TYPE: ARCHITECTURAL STONE TRIM COLOR: GRAY	SER 29 R
MFR: BORAL AMERICA 3. CULTURED STONE:	Z INI
TYPE: EUROPEAN CASTLE STONE COLOR: CHARDONNAY	
MFR: BORAL AMERICA BRICK:	FAS IO.: OR 9 OR 9
4. TYPE: STANDARD COLOR: MOUNTAIN BLEND (BODY)	
MFR.: MUTUAL MATERIALS	RO NO RO STO
BRICK: 5. TYPE: STANDARD COLOR: CANYON MIST	B Z Z Z Z Z Z Z Z Z Z Z Z Z Z Z Z Z Z Z
(ACCENT) 6. MFR.: MUTUAL MATERIALS	
7/8" CEMENT PLASTER CORNICE 7. COLOR: PAINT TO MATCH CANYON MIST BRICK	HILLS WASH (HILLS
BLACK ALUMINUM: STOREFRONT FRAMES AND BREAK METAL	
8. AWNINGS: QUARTER ROUND CANVAS OVER LIGHT METAL FRAMING;	REV DATE DESCRIPTION
COLOR: CHILLED WINE MFR: ROSE CITY AWNING CO.	
9. ELECTRICAL CLOSET DOORS & EMERGENCY EXIT DOORS: COLOR: PAINT TO MATCH CANYON MIST BRICK	
	DRAWN BY: XXX CHECKED BY: XXX
	ARCH. PROJECT NO.:
	CHV18022.0 Sheet name:
	EXTERIOR ELEVATIONS
	SHEET NUMBER:
_	A04.00

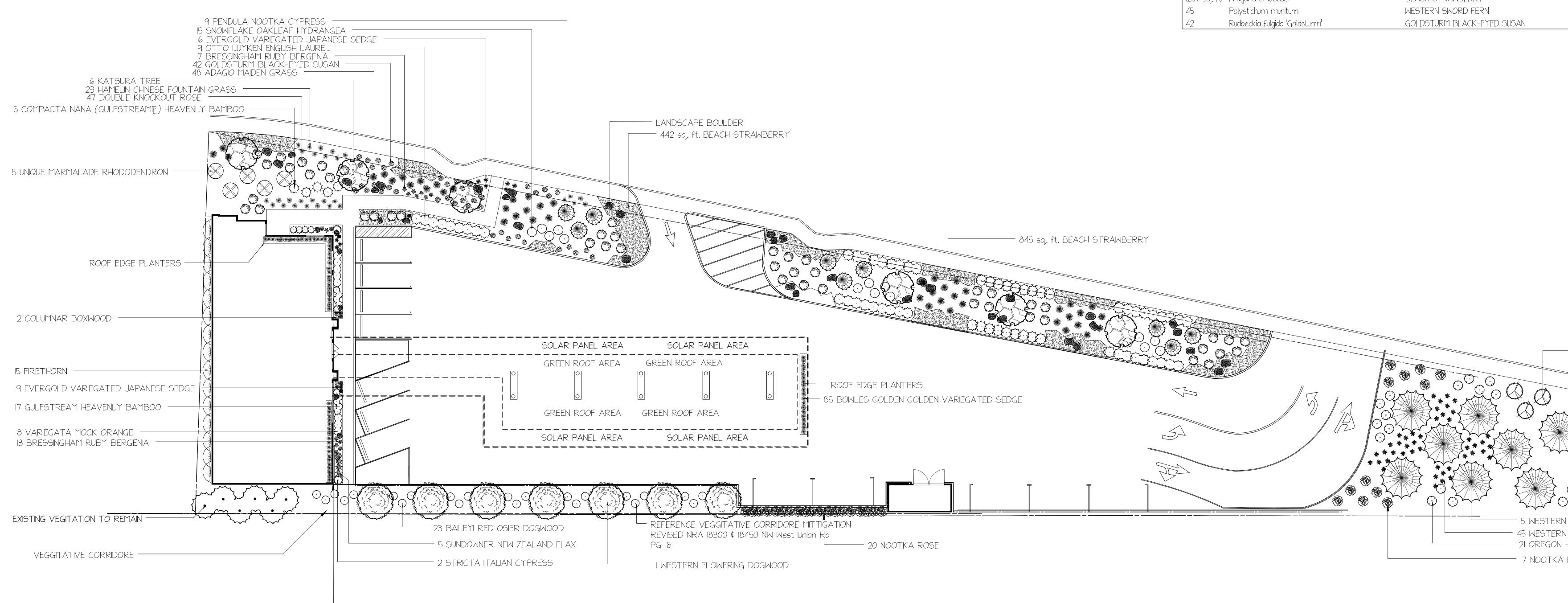


SOUTH ELEVATION



 1/8" = 1'-0"	7

			KEN McCRACKEN, ARCHITECT
			Architecture • Program Management • Permitting 16219 SE 12th Street Suite 202 Vancouver, WA 98683 CONTACT: MARTIN D. LAKEY PHONE: 360.719.1952 EMAIL: MLAKEY@PMDGINC.COM
			SEAL: PRELIMINARY - NOT FOR CONSULTANT:
7	EXTERIOR ELEVATION KEYNOTES	<u> </u>	
	X-X 1. NOT USED 2. CULTURED STONE: TYPE: ARCHITECTURAL STONE TRIM COLOR: GRAY MFR: BORAL AMERICA 3. CULTURED STONE: TYPE: EUROPEAN CASTLE STONE COLOR: CHARDONNAY MFR: BORAL AMERICA 8. BRICK: TYPE: STANDARD COLOR: MOUNTAIN BLEND (BODY) MFR:: MUTUAL MATERIALS BRICK: 5. TYPE: STANDARD COLOR: CANYON MIST (ACCENT) 6. MFR.: MUTUAL MATERIALS 7/8" CEMENT PLASTER CORNICE 7. 7. COLOR: PAINT TO MATCH CANYON MIST BRICK 8. AWNINGS: QUARTER ROUND CANVAS OVER LIGHT METAL FRAMING; COLOR: CHILLED WINE MFR: ROSE CITY AWNING CO. 9. ELECTRICAL CLOSET DOORS & EMERGENCY EXIT DOORS: COLOR: PAINT TO MATCH CANYON MIST BRICK		HILLSBORD FAST SERVE STORE NO.: 18450 NW WEST UNION ROAD. WASHINGTON COUNTY (HILLSBORO), OR 97229 (HILLSBORO), OR 97229
			DRAWN BY: XXX CHECKED BY: XXX ARCH. PROJECT NO.: CHV18022.0 SHEET NAME: EXTERIOR ELEVATIONS SHEET NUMBER:
5	MATERIALS LEGEND	<u> </u>	A04.01



¹ 18' HIGH X 14.5' WIDE GREEN WALL WITH DRIP IRRIGATION

IRRIGATION AND PLANTING AREA INFO

APPROX 4,170 SQ FT GREEN ROOF LANDSCAPED AREA IRRIGATED WITH SPRAY IRRIGATION

APPROX. 17,500 SQ FT LANDSCAPED AREA WITH SPRAY IRRIGATION

260 SQ FT GREEN WALL WITH PLANTINGS IRRIGATED WITH DRIP IRRIGATION.

Qty	Botanical Name	Common Name	
Trees			
8	Acer circinatum	VINE MAPLE	
3	Acer macrophyllum	OREGON MAPLE	
5	Arbutus menziesii	PACIFIC MADRONE	
6	Cercidiphyllum japonicum	KATSURA TREE	
9	Chamaecyparis nootkatensis 'Pendula'	PENDULA NOOTKA CYPRESS	
	Cornus nuttallii	WESTERN FLOWERING DOGWOOD	
2	Cupressus sempervirens 'Stricta'	STRICTA ITALIAN CYPRESS	
5	Tsuga heterophylla	WESTERN HEMLOCK	
Shrubs			
2	BUXUS SEMPERVIRENS 'GRAHAM BLANDY'	COLUMNAR BOXWOOD	
23	Cornus stolonifera 'Baileyi'	BAILEYI RED OSIER DOGWOOD	
15	Hydrangea quercifolia 'Snowflake'	SNOWFLAKE OAKLEAF HYDRANGEA	
21	Mahonia aquifolium	OREGON HOLLY GRAPE	
5	Nandina domestica 'Compacta Nana (GulfstreamP)'	COMPACTA NANA (GULFSTREAME) HEAVENL	
17	Nandina domestica 'Compacta Nana'	GULFSTREAM HEAVENLY BAMBOO	
8	Pittosporum tobira 'Variegata'	VARIEGATA MOCK ORANGE	
9	Prunus laurocerasus 'Otto Luyken'	OTTO LUYKEN ENGLISH LAUREL	
15	Pyracantha coccinea	FIRETHORN	
5	Rhododendron sp. 'Unique Marmalade'	UNIQUE MARMALADE RHODODENDRON	
37	Rosa nootkatensis	NOOTKA ROSE	
47	Rosa sp. ' Double Knockout'	DOUBLE KNOCKOUT ROSE	
Ornamenta	l Grasses		
85	Carex elata 'Bowles Golden'	BOWLES GOLDEN GOLDEN VARIEGATED SEDG	
15	Carex hachijoensis 'Evergold'	EVERGOLD VARIEGATED JAPANESE SEDGE	
48	Miscanthus sinensis 'Adagio'	ADAGIO MAIDEN GRASS	
23	Pennisetum alopecuroides 'Hamelin'	HAMELIN CHINESE FOUNTAIN GRASS	
5	Phormium tenax 'Sundowner'	SUNDOWNER NEW ZEALAND FLAX	
Perennials (and Annuals		
20	Bergenia cordifolia 'Bressingham Ruby'	BRESSINGHAM RUBY BERGENIA	
1287 sq. ft	Fragaria chiloensis	BEACH STRAWBERRY	
45	Polystichum munitum	WESTERN SWORD FERN	
42	Rudbeckia fulgida 'Goldsturm'	GOLDSTURM BLACK-EYED SUSAN	

